

# Personal Space Weather Station

#### Nathaniel A. Frissell, W2NAF

New Jersey Institute of Technology, K2MFF

Special Thanks To Philip J. Erickson, W1PJE MIT Haystack Observatory

ams

http://hamsci.org

Evan J. Markowitz, KD2IZW New Jersey Institute of Technology, K2MFF

# What is Space Weather?

- •Space weather is *broad* field, covering solar, heliospheric, magnetospheric, ionospheric physics, meteorology, aerospace engineering, etc...
- •Definition: "Space weather refers to conditions on the Sun and in the space environment that can influence the performance and reliability of space-borne and ground- based technological systems, and can endanger human life or health."

[National Space Weather Program]



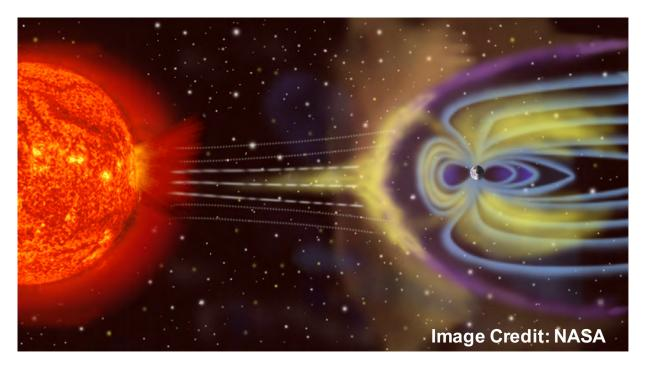


# Where is Space Weather?

•Sun (Heliosphere)

Solar Wind

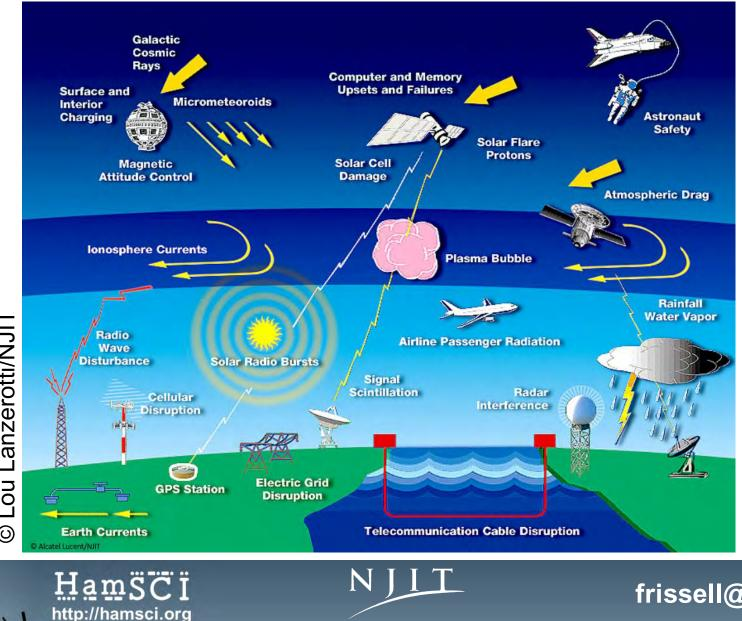
- •Magnetosphere
- Ionosphere



HamSCI http://hamsci.org



### What does Space Weather affect?



Cou Lanzerotti/NJIT

# But... Space Weather? Or Climate?

- •We talk about Space Weather all of the time.
- •But really, we have some understanding of space climate, not space weather.
- •Climate example:
  - 11 Year Solar Cycle
  - Ionosphere Day/Night Cycle
  - Seasonal variations in propagation
- •Weather example

http://hamsci.org

- Solar flares
- Geomagnetic storms



# **Space Weather Station Goals**

As hams building a Personal SW Station, what do we want to do?

Hams:

- Know the best frequencies for working DX
- Understand the RFI Environment
- Communicate better during emergencies

#### Scientists:

- Better sample the environment
- Better understand near-Earth Space

Operations

Research





# Outline

- I. The Space Environment
- II. Traveling Ionospheric Disturbances
- III. My Vision of a Personal Space Weather Station
- IV. HF Receiver Instrument
- V. Project Goals and Timeline



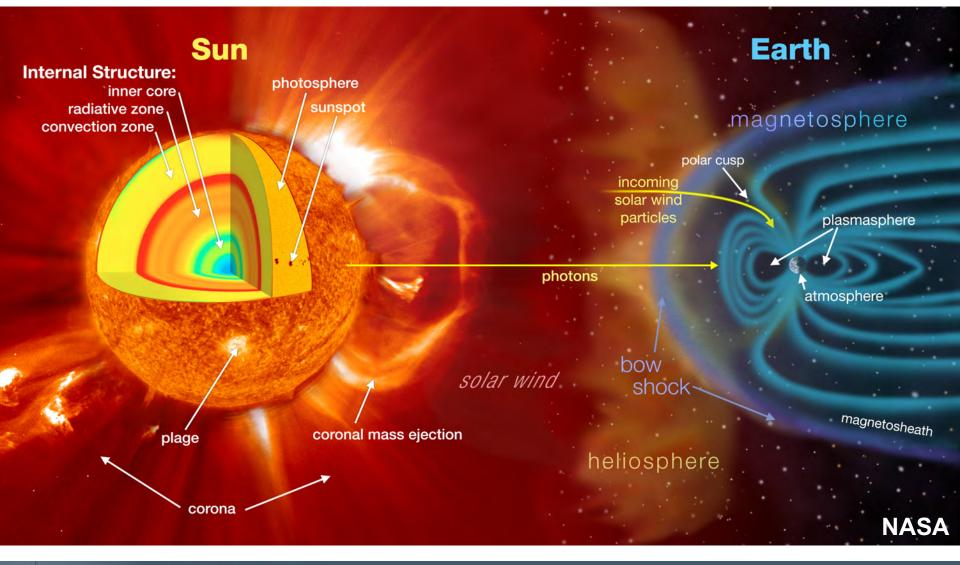


# The Space Environment





# **Solar-Terrestrial Environment**



HamSCI http://hamsci.org NJIT

# **Solar-Terrestrial Environment**

Solar Flares Coronal Holes

Sunspots/Solar Cycle

F10.7 cm Radio Emissions Solar EUV Irradiance

Coronal Mass Ejections

HamSCI

http://hamsci.org

Solar Radiation Storm

Solar Wind

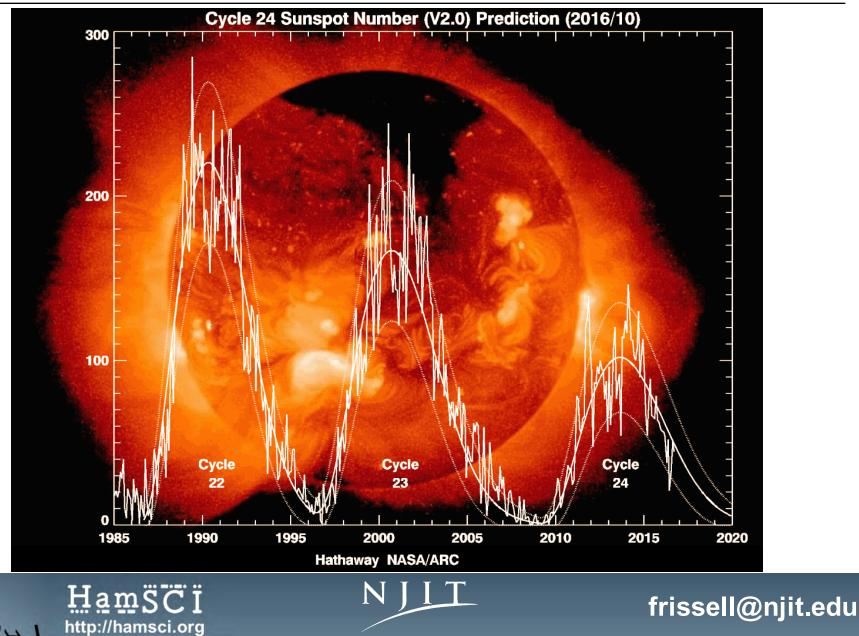
Aurora Ionosphere Total Electron Content Ionospheric Scintillation Ground Induced Currents

Geomagnetic Storms

Magnetosphere

Steele Hill/NASA/NOAA

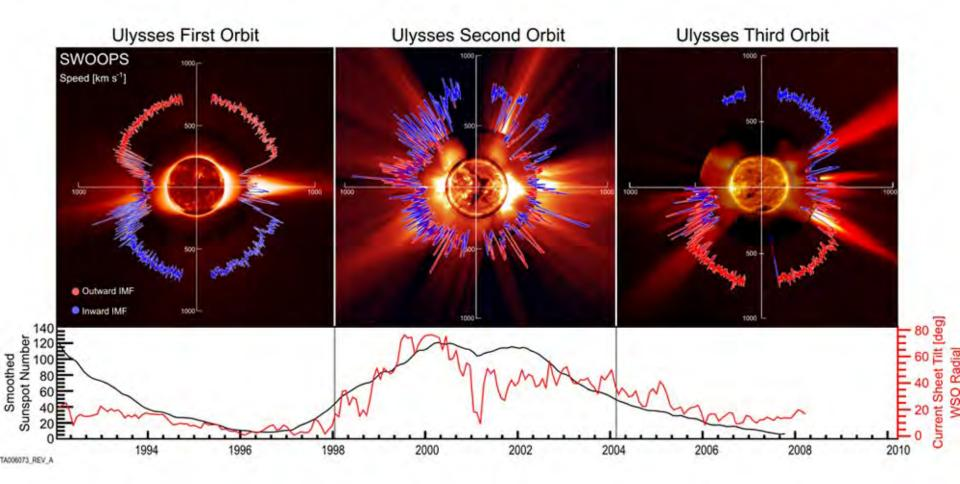
# **Sunspot Cycle**



# Solar Wind Over a Solar Cycle


HamSCÏ

http://hamsci.org



[McCommas et al., 2008, doi:10.1029/2008GL034896]

### **Differential Rotation**



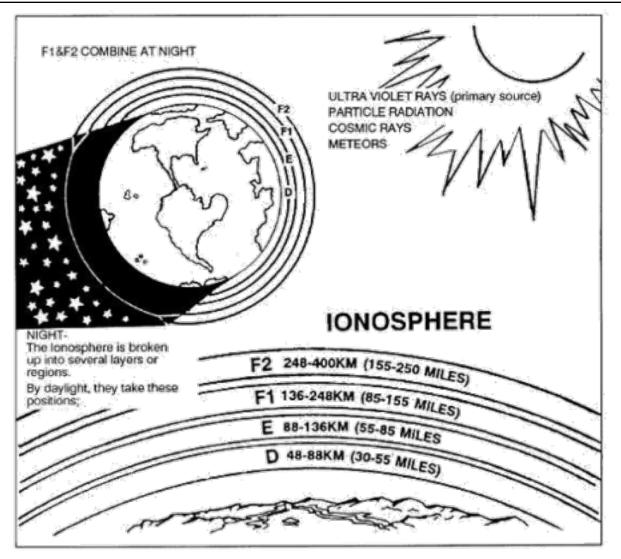
<u>HamSC</u>Ï http://hamsci.org



frissell@njit.edu

[NASA]

# lonosphere



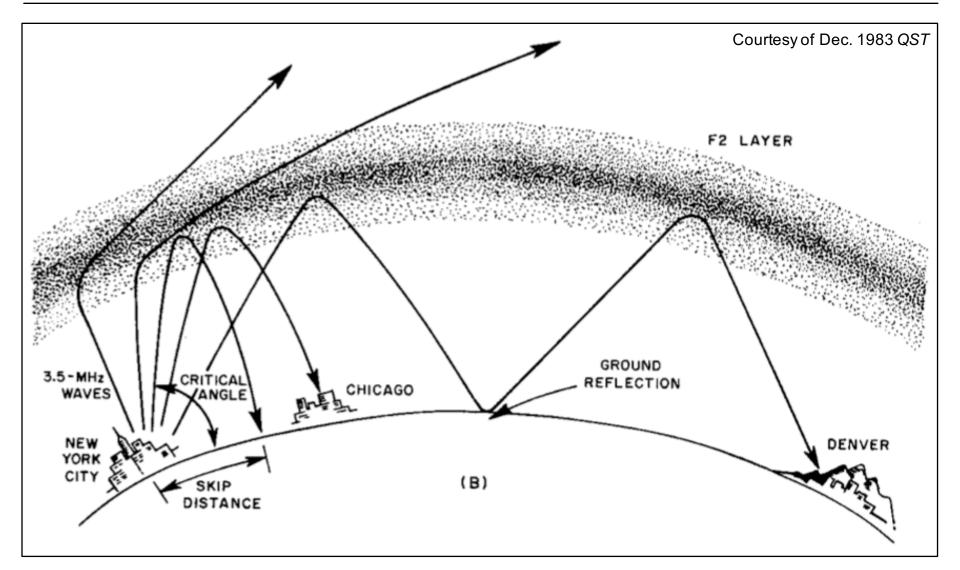
<u>Ham</u> SC Ï http://hamsci.org



# **Skip Propagation**

HamSCÏ

http://hamsci.org



N

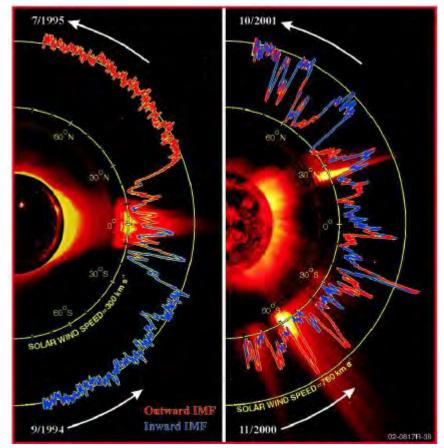
# Solar Wind & IMF

- •Travel time to Earth: 2 to 4 days
- •Magnetic field vector varies in magnitude & direction (~5 nT)
- •Velocity: 300 to 800 km/s

Ham<u>SC</u>I

http://hamsci.org

- •Density: 3 to 50 cm<sup>-3</sup>
- •Temperature:  $\sim 10^5$  K



[de Castro, 2008, doi:10.1007/s10509-008-9894-4]

# **Sun Facts**

- The 11-year cycle is really a 22-year cycle (taking polarity flip into account)
- •Total solar luminosity (dominated by visible light) varies only by ~0.1%
- •Emission in UV & X-rays varies by orders of magnitude over the cycle.
- Sunspots
  - Regions of strong magnetic field
  - Dark because they are cool






#### **NOAA Space Weather Prediction Center**

C 🛈 www.swpc.noaa.gov	역 ☆ 🚾 🖾 💩 🕈 🖾 🗄
NATIONAL OCEANIC AND ATMOS	DICTION CENTER PHERIC ADMINISTRATION Sunday, February 04, 2018 21:00:38 UTC
HOME ABOUT SPACE WEATHER PRODUCTS AND MEDIA AND RESOURCES SUBSCRIBE ANNUAL M SPACE WEATHER CONDITIONS on NOAA Scales	Global Scale Predictio
24-Hour Observed Maximums R S G none none none	R S G none none
Solar Wind Speed: <b>379</b> km/sec Solar Wind Magnetic Field Noon 10.7cm Radio Flux: <b>73</b> sfu	ds: Bt <b>5</b> nT, Bz <b>0</b> nT

http://hamsci.org

# **Solar Flares**

- •Sudden increase in electromagnetic energy from localized regions on the sun.
- •Energy travels at the speed of light (8 min to Earth)
- •Soft X-Ray (0.1-0.8 nm) Earthward-directed energy can cause HF radio blackouts.
- •Often, but not always, accompanied by a CME.



NASA SDO Observation of X9.3 Solar Flare on Sept 6, 2017



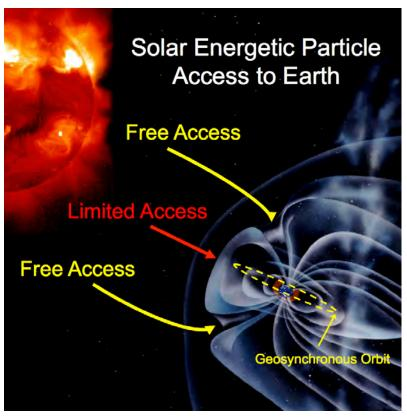


# **Solar Radiation Storm**

- •Large-scale magnetic eruption on the sun accelerates charged particles to very high velocities.
- Associated with CMEs or Solar Flares
- •Accelerated protons are most important
  - 1/3 speed of light (100,000 km/s)
  - 15 min to hours to reach Earth
- •Guided by field lines into polar regions.
- Lasts for hours to days

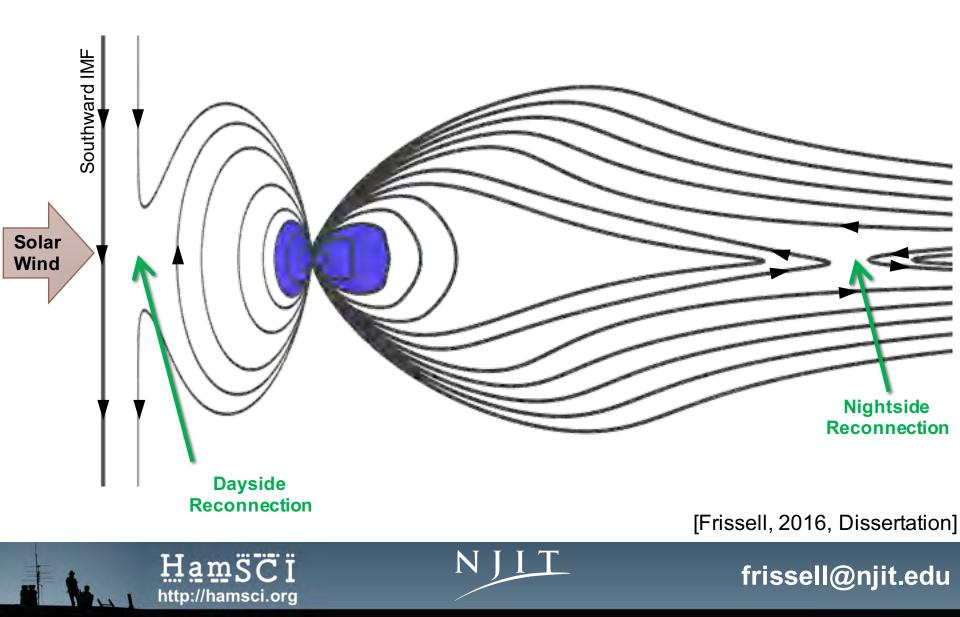
Ham<u>SC</u>I

http://hamsci.org



[NASA / Annotated by H. Singer]


### **Getting Energy into the Magnetosphere**



### **Substorms**

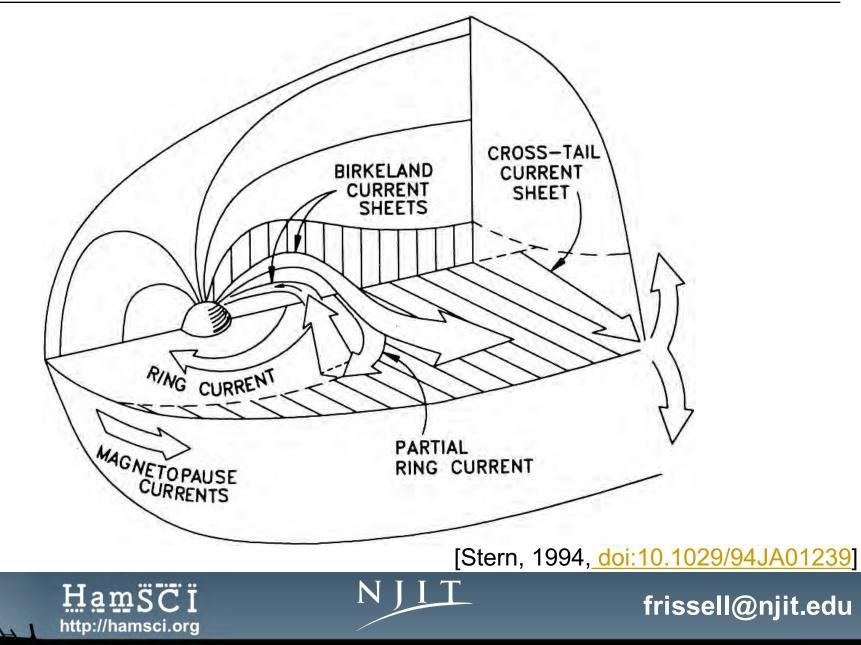
HamSCÏ

http://hamsci.org



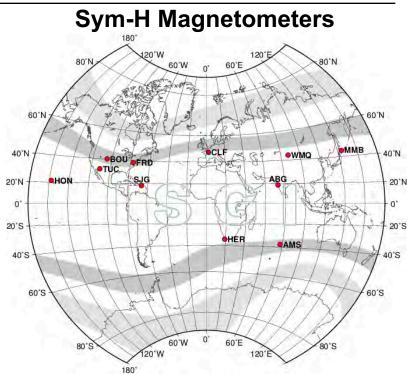
[Visualization by NASA]

# **Magnetospheric Current Systems**

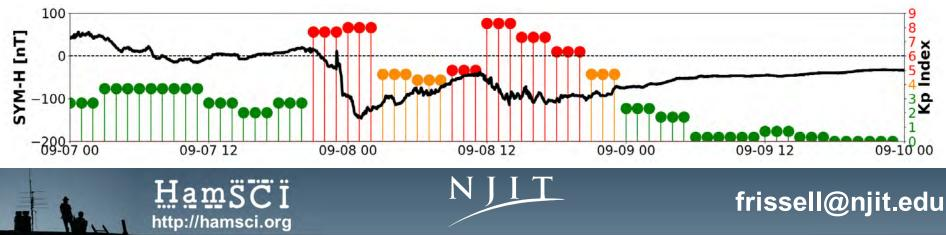


# **Geomagnetic Storms**

- •Fast CMEs and CIR/HSSs can lead to geomagnetic storms.
- •Requires efficient energy exchange between solar wind and magnetosphere (extended periods of southward Bz and high-speed solar wind).
- •Defined by negative excursion in Dst/Sym-H indices.



http://isgi.unistra.fr/indices\_asy.php

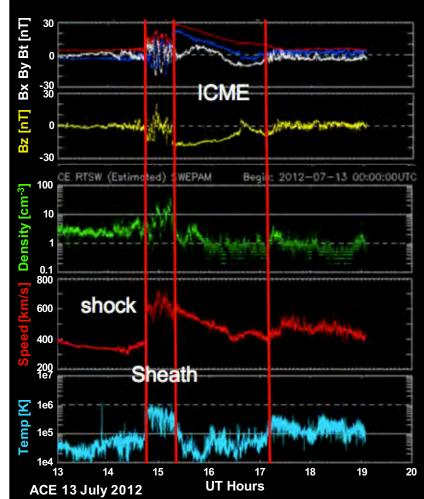


# **Coronal Mass Ejections (CME)**

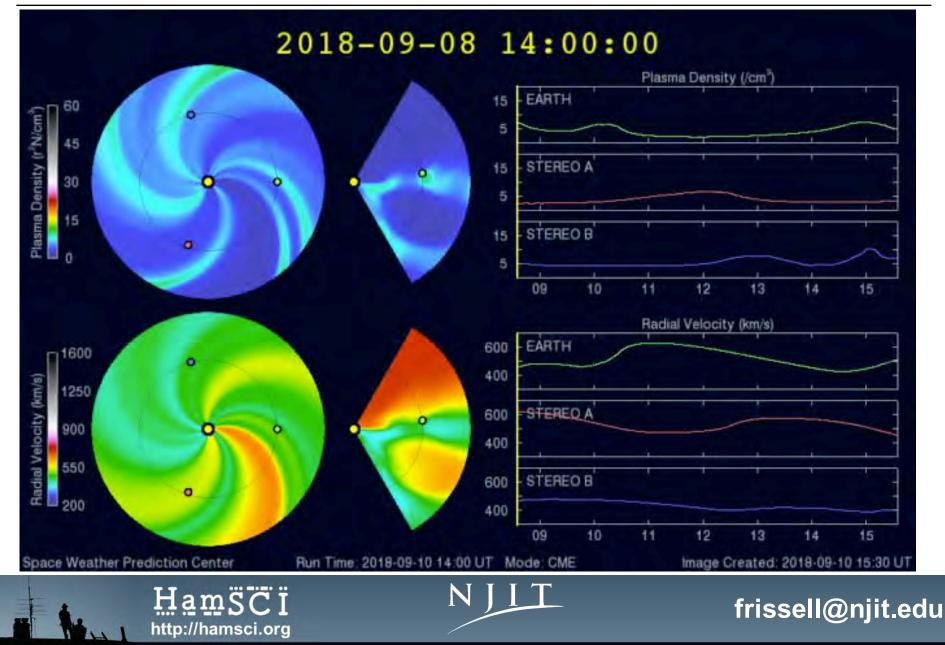
- •Large eruption of plasma and magnetic field from the solar corona.
- •More common during solar maximum.
- •Most distinguishing feature: A strong magnetic field with large out-of-the-ecliptic components.
- •Speeds from 250 to 3000 km/s (0.75-5 days to Earth).
- •Slow CMEs merge into solar wind.
- •Fast CMEs plow into solar wind and form shock waves.

HamSCI

http://hamsci.org



# **WSA-Enlil Model**




# High Speed Streams (HSSs)

- •High Speed Streams are fast moving solar wind released from coronal holes.
- •HSSs overtaking slow plasma creates compressed Corotating Interaction Regions
- Coronal holes
  - Appear dark in EUV and soft X-ray because of cooler and less dense than surrounding plasma
  - Regions of open, unipolar magnetic fields (this allows HSS to escape)
  - More common during solar minimum suo/AIA
  - Can last through several solar rotations

HamSCI

http://hamsci.org

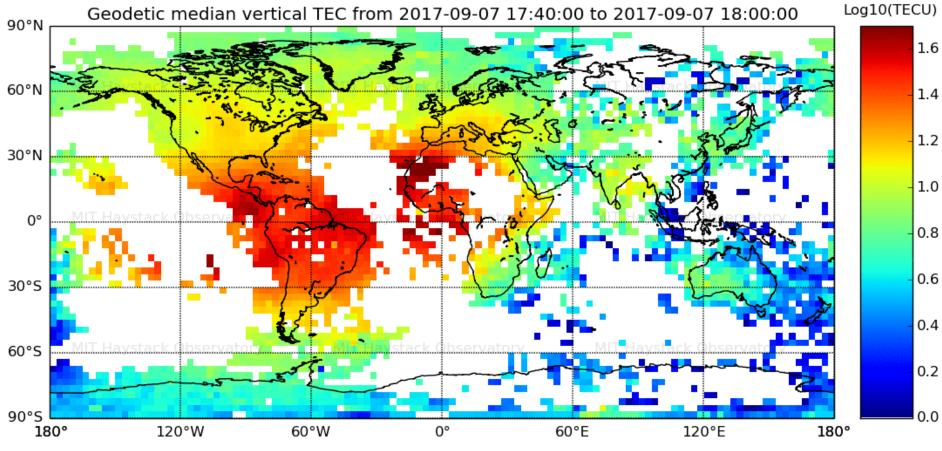


[NASA SDO]

# **Geomagnetic Storm**

HamSCI

http://hamsci.org



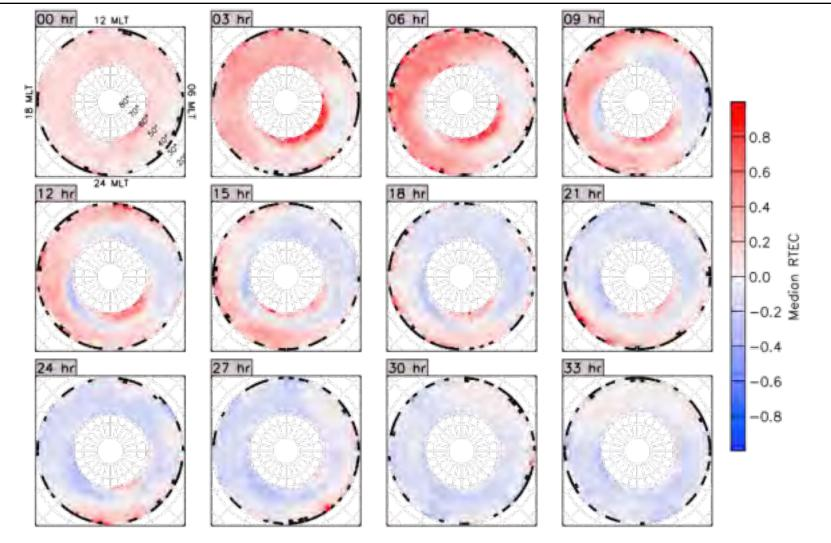
© 2017 MIT Haystack Observatory

© MIT Haystack Observatory / Anthea Coster

### **Ionospheric Storm Response**

HamSCÏ

http://hamsci.org



Ν

#### [<u>Thomas et al., 2016]</u>

# Kp/ap

- Index of geomagnetic perturbation
- Kp is logarithmic, ap is linear
- 3 hour resolution
- "p" stands for planetary

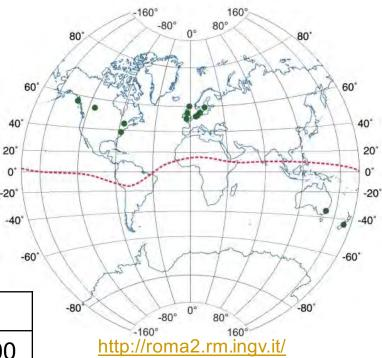
Ham<u>SC</u>I

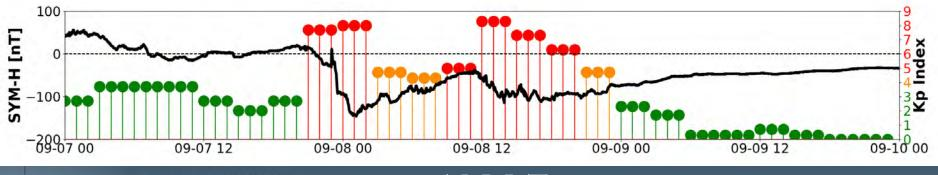
http://hamsci.org

 Perturbations are normalized for each station before being combined into a planetary value.

Кр	0	1	2	3	4	5	6	7	8	9
ар	0	4	7	15	27	48	80	132	207	400



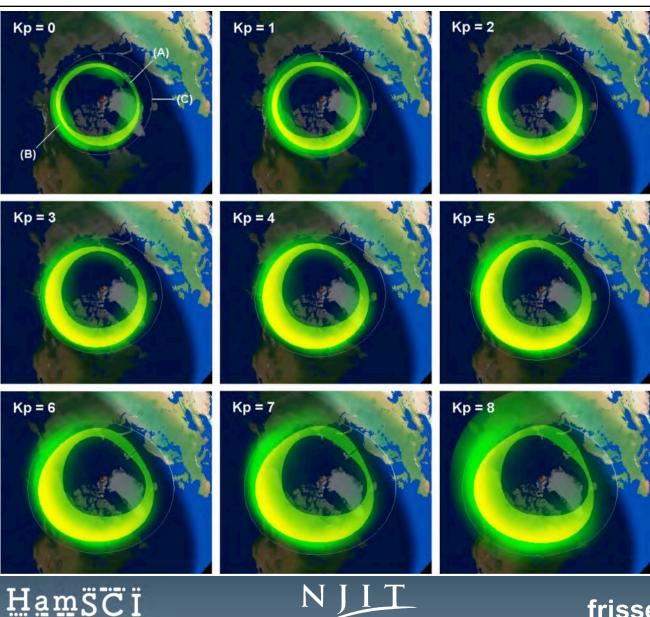




### Kp and the Auroral Oval

2011, doi:10.1051/swsc/2011003] et a;, Signeres

http://hamsci.org



# Auroral Electroject (AE/AL/AU)

**Auroral Electrojet** indices senses auroral zone currents with ground magnetometers

- Auroral Upper (AU): Eastward Electrojet
- Auroral Lower (AL): Westward Electrojet
  - Tracks substorm development


Ham<u>SC</u>Ï

http://hamsci.org

• AE = AU – AL: Integrated auroral activity



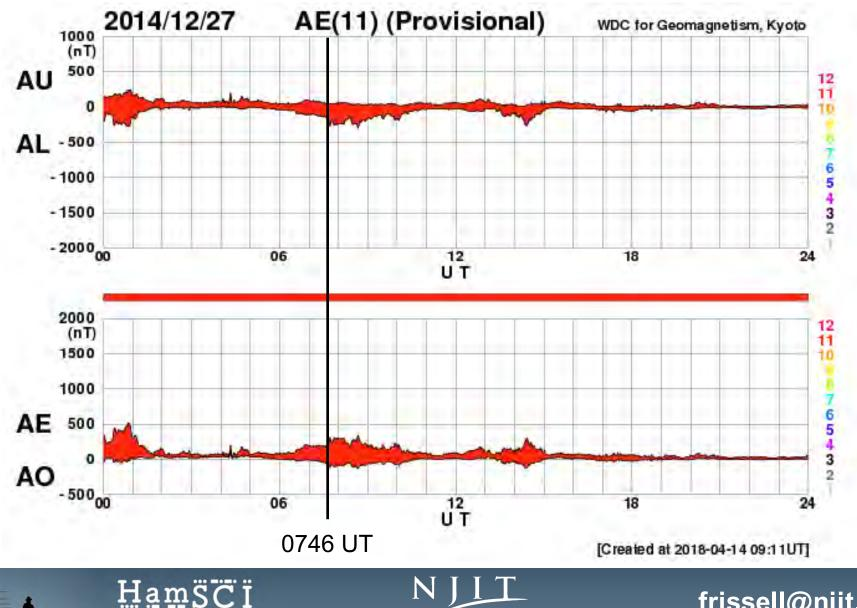
Day



frissell@njit.edu

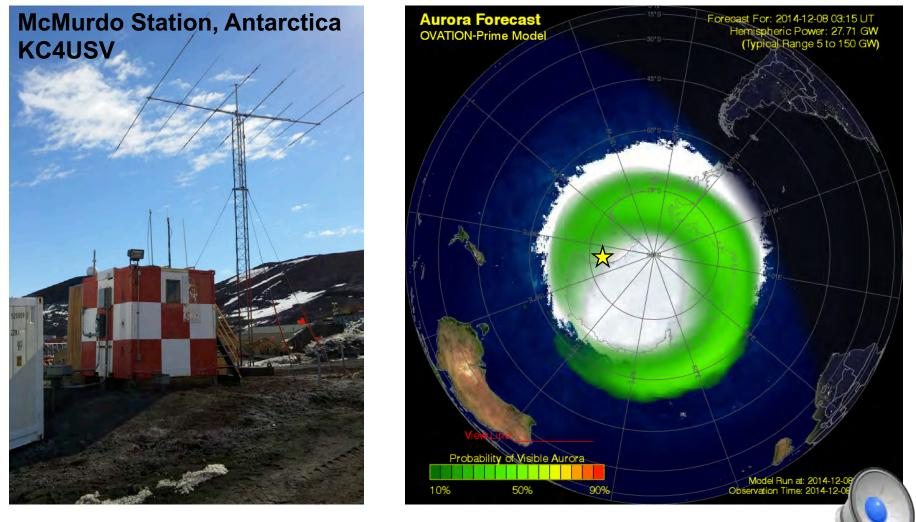
Night

# Auroral Electroject (AE/AL/AU/AO)



http://hamsci.org

# **Space Weather and Ham Radio**



20141227 0746 UT Aurora @ KC4USV 14010 kHz

HamSCÏ

http://hamsci.org

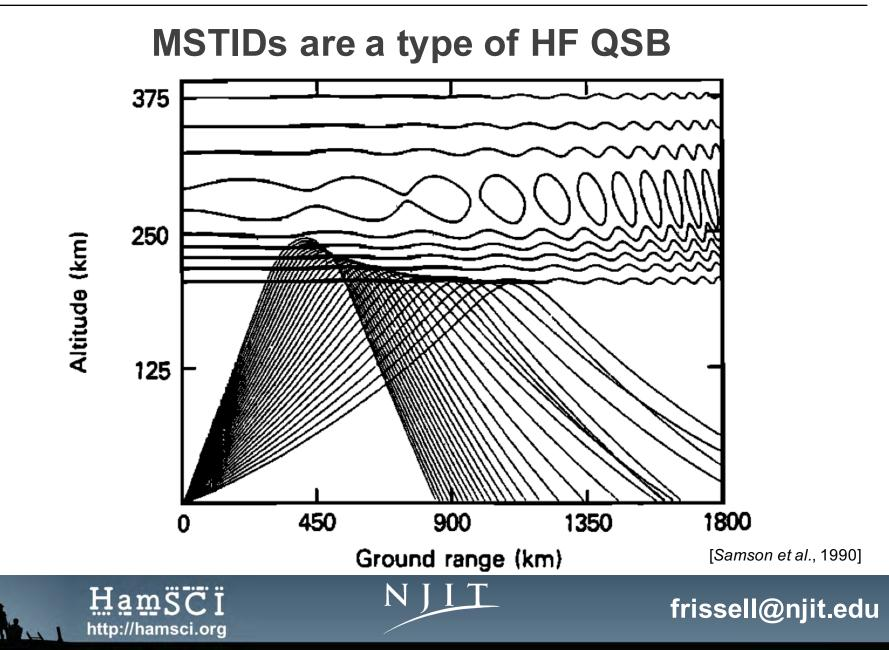


# **MSTID Science**

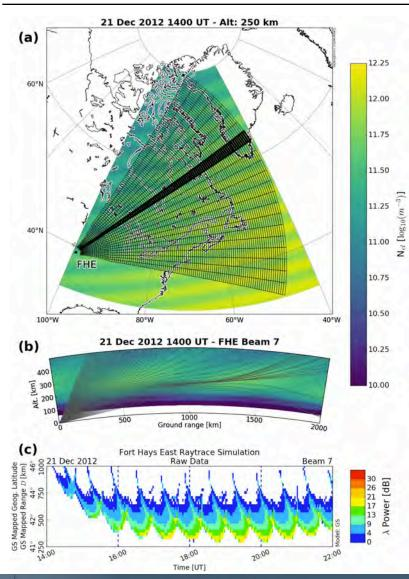




#### Medium Scale Traveling Ionospheric Disturbances



#### Medium Scale Traveling Ionospheric Disturbances



http://hamsci.org

Ray trace simulation illustrating how SuperDARN HF radars observe MSTIDs.

- (a) Fort Hays East (FHE) radar field of view superimposed on a 250 km altitude cut of a perturbed IRI. FHE Beam 7 is outlined in bold.
- (b) Vertical profile of 14.5 MHz ray trace along FHE Beam 7. Background colors represent perturbed IRI electron densities. The areas where rays reach the ground are potential sources of backscatter.
- (c) Simulated FHE Beam 7 radar data, color coded by radar backscatter power strength. Periodic, slanted traces with negative slopes are the signatures of MSTIDs moving toward the radar.

[Frissell et al., 2016]

#### **MSTIDs Caused by Aurora?**

Svalbard, 2010, N. Frissell

frissell@njit.edu

HamöCÏ http://hamsci.org

NJIJ

# **MSTIDs Caused by Aurora?**

- •Except for point sources, it is very difficult to track any single MSTID over its entire lifetime.
- •Observational papers generally report
  - Equatorward propagation from high latitudes
  - Lots of activity in fall and winter
  - High and midlatitude MSTIDs are similar
- •1970s Theory Linked MSTIDs to Auroral AGWs
  - Lorenz Forcing by Auroral Current Surges
  - Joule Heating by Auroral Particle Precipitation

[e.g., Chimonas and Hines, 1970; Francis, 1974]


# **MSTIDs Caused by Aurora?**

- •Many observational papers try to link MSTIDs to geomagnetic activity.
  - Theory
  - Equatorward propagation

://hamsci

- Originates from Auroral Zone
- •Correlation of MSTID observations with space weather indices is marginal.
- •If not the aurora, what else could it be?

[Samson et al., 1989, 1990; Bristow et al., 1994, 1996; Grocott et al., 2013; Frissell et al., 2014]



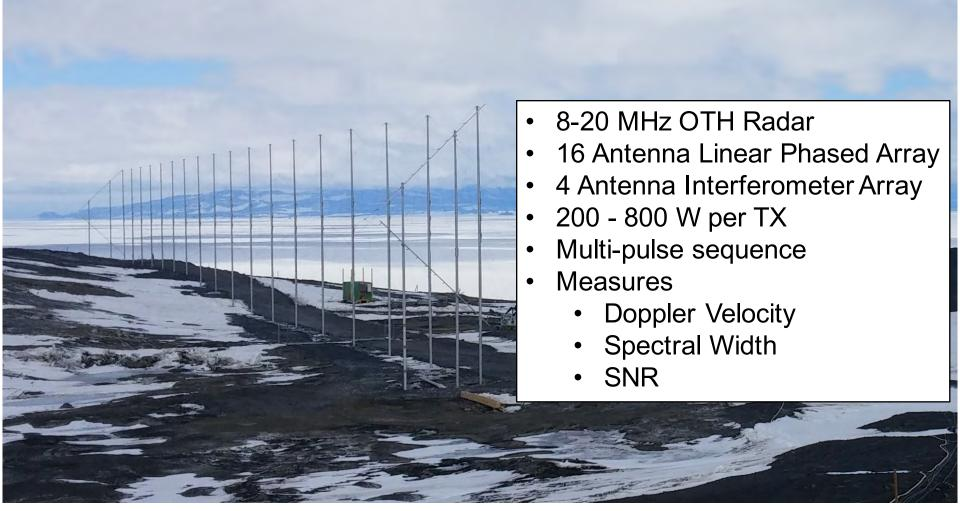
SuperDARN Radar, McMurdo Station Antarctica

Photo N. Frissell, 2014







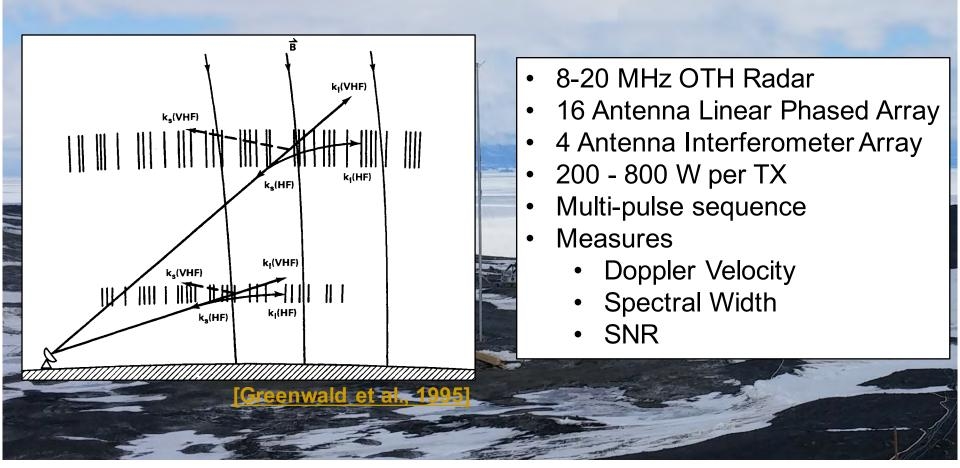


SuperDARN Radar, McMurdo Station Antarctica

HamSCI

http://hamsci.org

Photo N. Frissell, 2014



SuperDARN Radar, McMurdo Station Antarctica

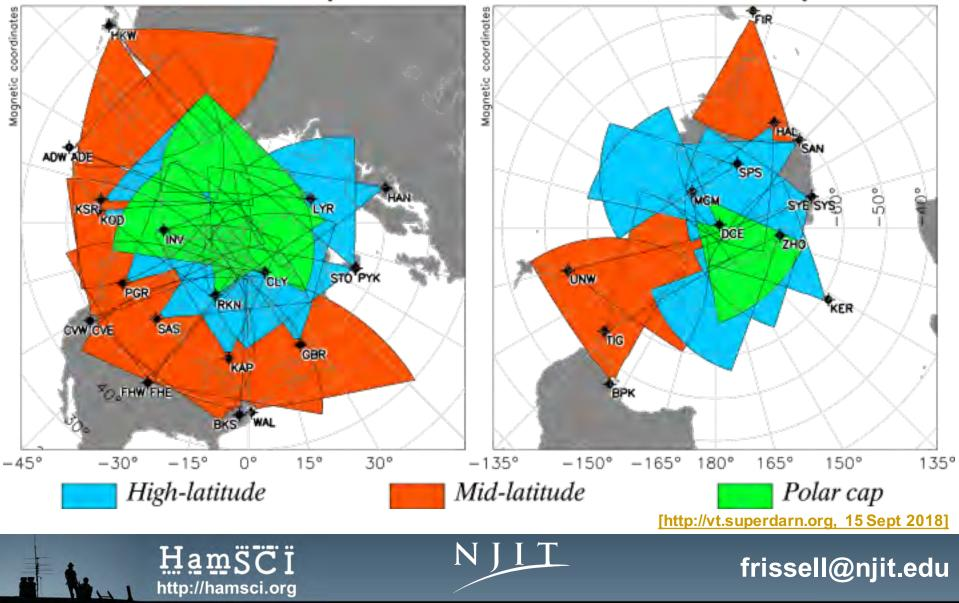
HamSCI

http://hamsci.org

Photo N. Frissell, 2014

#### Northern Hemisphere

#### Southern Hemisphere



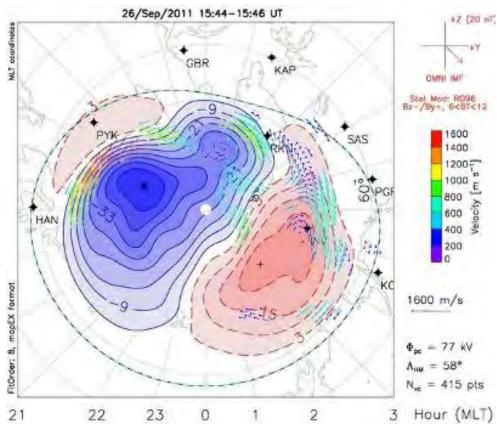
#### **Magnetospheric Convection**

#### ©The COMET Program / UCAR



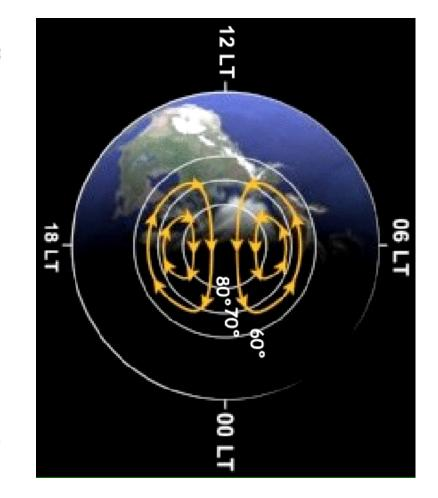






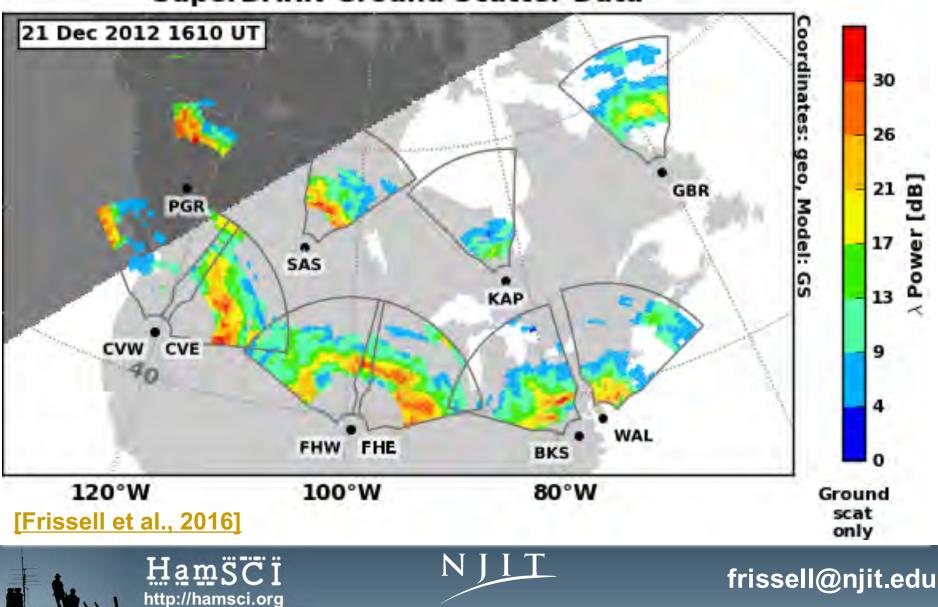
HamSCÏ

http://hamsci.org

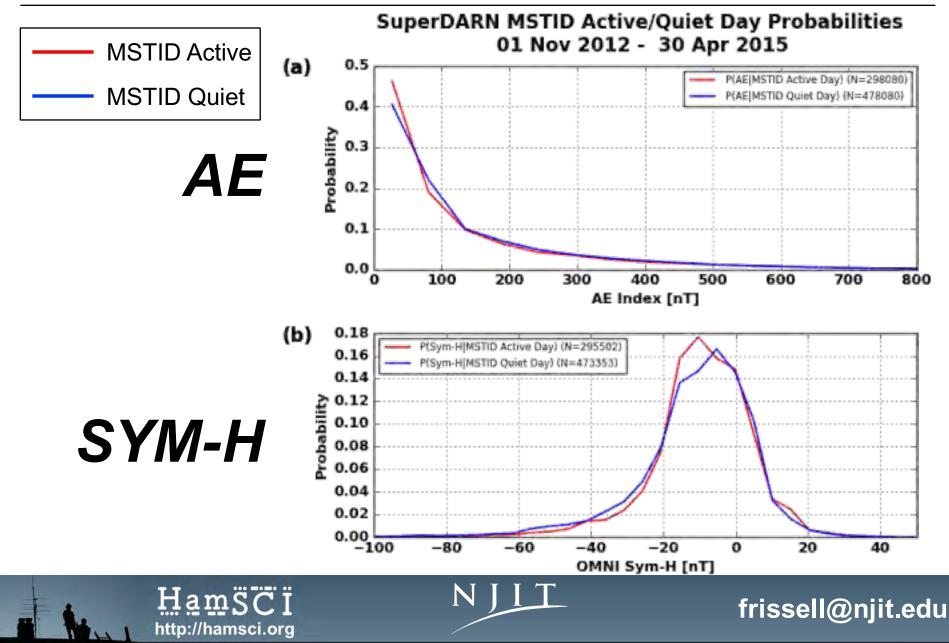


#### SuperDARN MSTID Study

#### SuperDARN Ground Scatter Data



#### Is it the Aurora?



#### It's Cold Outside!

#### The Guardian

Video: Cold and dangerous blast of polar air grips much of United States

US polar vortex: extreme cold weather heads to east coast - live

Four die in central US temperatures as low as -37F (-38.3C)

Cold air moves towards east coast

Live coverage of all developments

Paul Owen Tue 7 Jan 2014 11.47 EST

4.47pm

Summary

Here is a summary of the key events of the day so far:

· Cold air from the Arctic meant record cold temperatures spread from the Midwest to the south and east of the US and eastern Canada on Tuesday, affecting as many as 187 million people.

· It was hazardous to go outside in many places, thousands of flights were cancelled, and schools and businesses were shut in some locations.

• Temperatures were expected to be 25 to 35F (14-19C) below normal from the Midwest to the Southeast, the National Weather Service warned. In New York's Central Park, the temperature was 4F (-16C), with 32mph winds making it feel much colder. Homeless shelters were "overflowing", Reuters reported. Chicago was -9F (-23C), Detroit -11F (-24C), Washington 9F (-13C) and Boston 12F (-11C). Even in the south, Atlanta recorded its coldest weather for the date for 44 years, with the temperature dropping to 6F (-14C).

. Wholesale electricity prices spiked and the price of oil rose 42c to nearly \$94 a barrel.

 Many across the US and Canada took to Twitter and Instagram to post pictures and details of their freezing homes and chilly commutes to work.

4.25pm

I've just been speaking to Margot Douaihy in **Northampton, Massachusetts**, a "beautiful college town of about 30,000 people" three hours north of Manhattan.

We're used to inclement weather in New England, of course, but the sudden deep chill and strong winds make being outside unbearable. The air is impossible. Walking outside for five minutes was painful: a deep breath is like inhaling fire, my knees locked, my fingers went numb in my gloves. Any snow that remained from the weekend blizzard turned into cement.

Our New York Times froze to the sidewalk; I can't move it. It adorns the front sidewalk like a stone statue. The thin ice is mottled, thicker ice sheets are clear. The only colour this morning was the frozen canoe in the backyard. People inch by, covered head to toe, like astronauts.

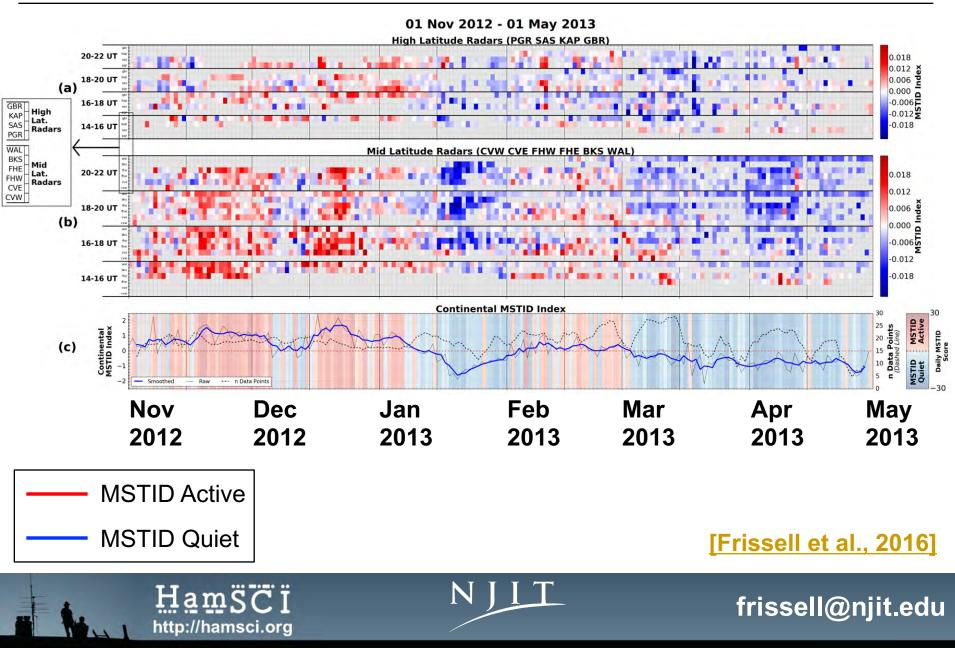


#### NJIT Center for Solar-Terrestrial Research

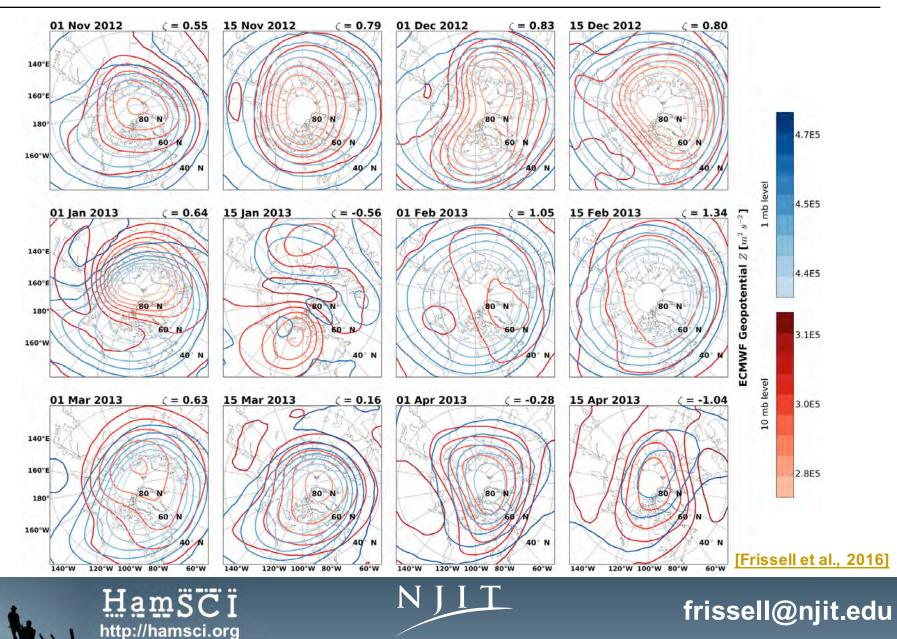




## **MSTIDs Nov 2012 – May 2013**

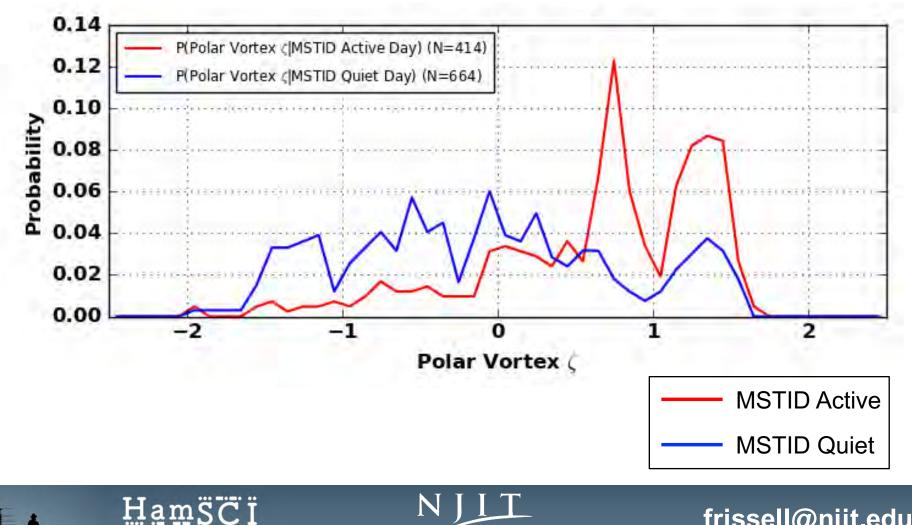


#### **Polar Vortex**



#### **Correlation with Polar Vortex!**

http://hamsci.org



# Making a Discovery

http://hamsci.org

- •MSTID SuperDARN Science worked just by measuring amplitudes AND putting them into a coherent picture.
- •SuperDARN SNR is NOT calibrated across radars
- •Needed a way to normalize everything.
- •We could still get good science out of that.
- •By putting together a coherent picture from many sensors, we made a discovery!
- •We could do the same with Ham Radio.



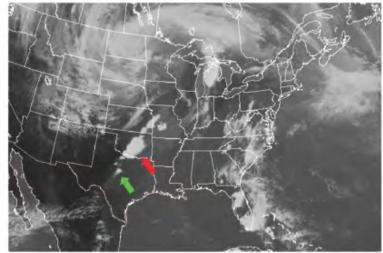
#### **Development of Tornado Cell**

#### (a) 18:15(UT) 05/20 2013

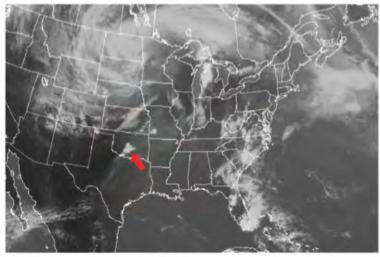


(c) 20:15(UT) 05/20 2013

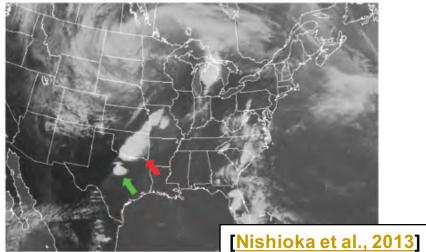
1



(b) 19:15(UT) 05/20 2013



(d) 21:15(UT) 05/20 2013



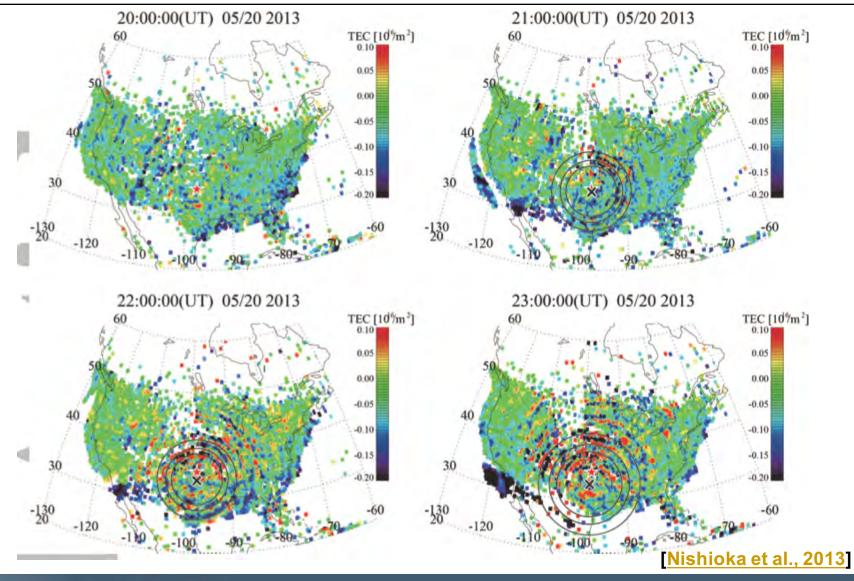
HamöčÏ http://hamsci.org



### **MSTID Resulting from Tornado**

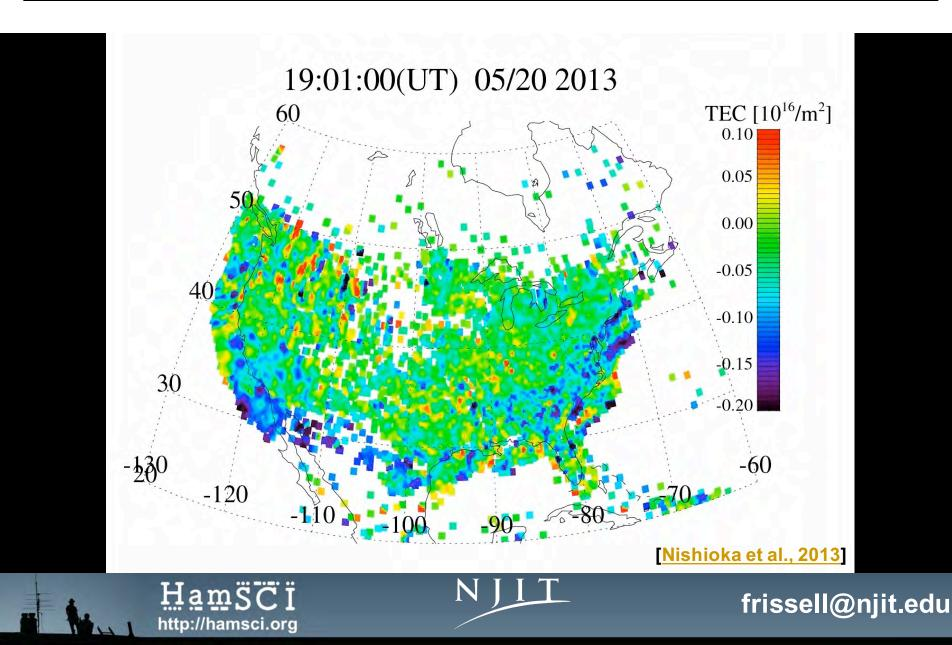
HamSCÏ

http://hamsci.org



N

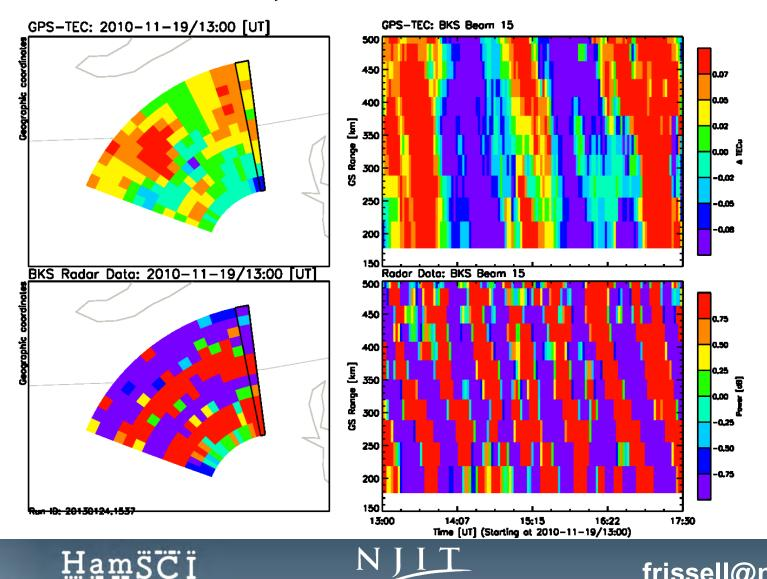
#### **MSTID Resulting from Tornado**



#### **GPS-TEC vs SuperDARN TIDs**

#### GPS-TEC vs SuperDARN Radar

http://hamsci.org



# My Vision of a Personal Space Weather Station





### **Personal Terrestrial WX Station**

- Multi-instrument
- Internet Connected
- Easy Set-Up
- Reasonable Cost

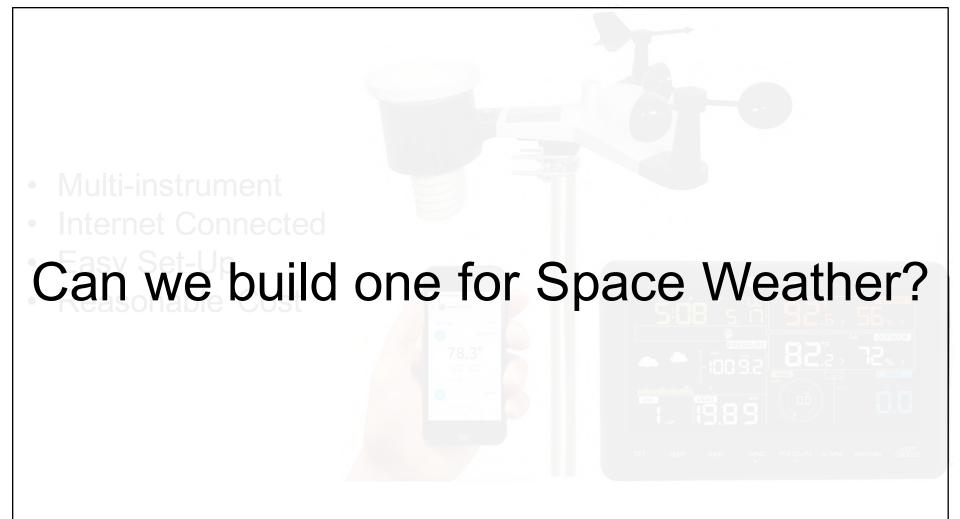


#### Ambient Weather WS-2902





#### **Personal Terrestrial WX Station**



Ambient Weather WS-2902





## **Instrument Possibilities**

- •Ground Magnetometer?
- •GPS-TEC Receiver?
- Ionosonde?
- •Riometer?
- •WWV/Standards Station Monitor?
- •RBN/PSKReporter/WSPR Receiver?
- •Lightning Detector?

http://hamsci.org

•Others?

What makes sense for a personal, ground-based local station?


# **Ground Magnetometers**

- Detect Ionospheric & Space Currents
- Geomagnetic Storms
- Geomagnetic Substorms
- Kp and Ap are derived from GMAGs data.



HamSCI

http://hamsci.org



# **GPS Total Electron Content**

- Total Number of electrons between ground and GPS Satellite
- Measured by examining delay between two GPS Frequencies
- Traveling lonospheric Disturbances
- Storm Effects
- Ionospheric Scintillations

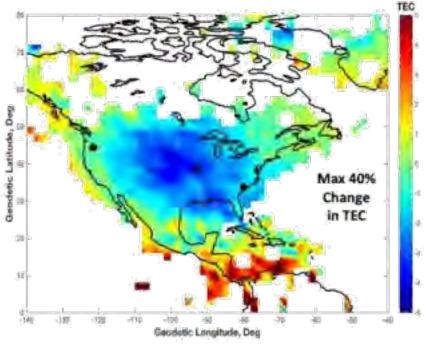
HamSCI

http://hamsci.org

#### Solar Eclipse GNSS Vertical Total Electron Content

21 August 2017

Difference in TEC at 18:15 UT from start of solar eclipse at 16:45 UT



Support: NSF AGS-1242204, NASA NNX17AH71G



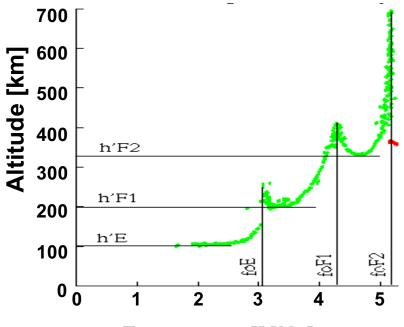
#### lonosondes

- Vertical Incidence HF Radar
- Measure Plasma Density for bottomside Ionosphere



[Dr. Terry Bullett, W0ASP, U of Colorado]

 $f_{pe} \approx 9\sqrt{n_e}$ 



Frequency [MHz]

<u>Ham</u><u>S</u><u>C</u><u>I</u> http://hamsci.org



#### Riometer

- •Relative Ionopheric Opacity Meter
- •Directly measures absorption of cosmic rays
- Indirectly measures electron density, particle precipitation
- •Typically passive instrument 30-50 MHz



http://hamsci.org

IRIS - Imaging Riometer for Ionospheric Studies in Finland (<u>http://kaira.sgo.fi/)</u>

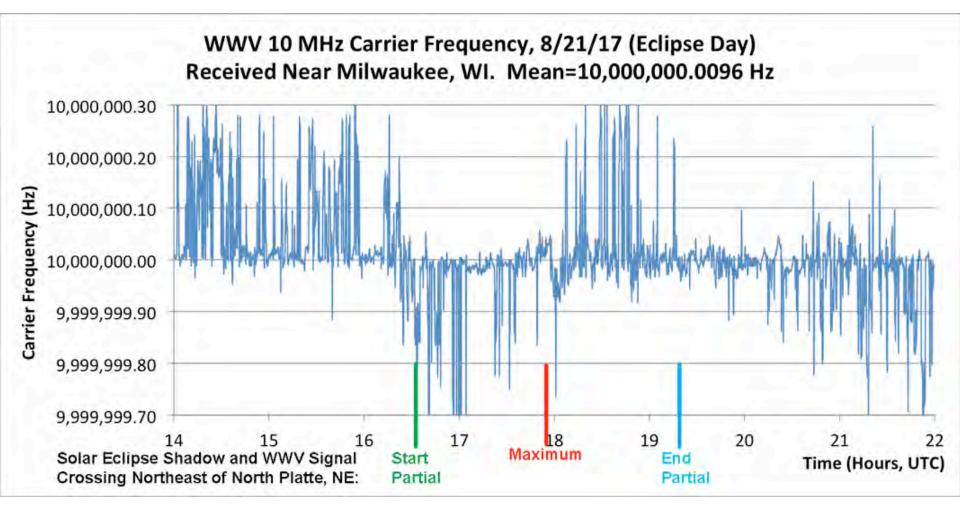
frissell@njit.edu

Photo: Derek McKay

#### **WWV/CHU Standards Monitor**

HamSCÏ

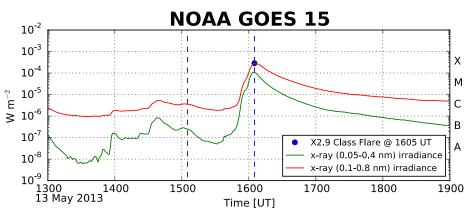
http://hamsci.org



Steve Reyer, WA9VNJ

# RBN/PSKReporter/WSPRNet RX



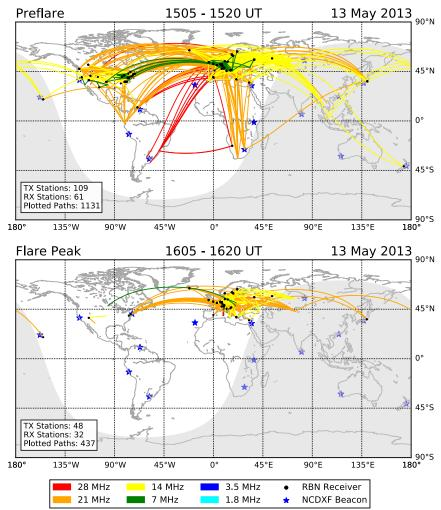


[Frissell et al., 2014, Space Weather]

HamSCI

http://hamsci.org

#### **Reverse Beacon Network** Solar Flare HF Communication Paths



# **Lightning Detector**

- •Signatures from LF to VHF/UHF
- •On HF, lightning noise can propagate long distances and disrupt communications

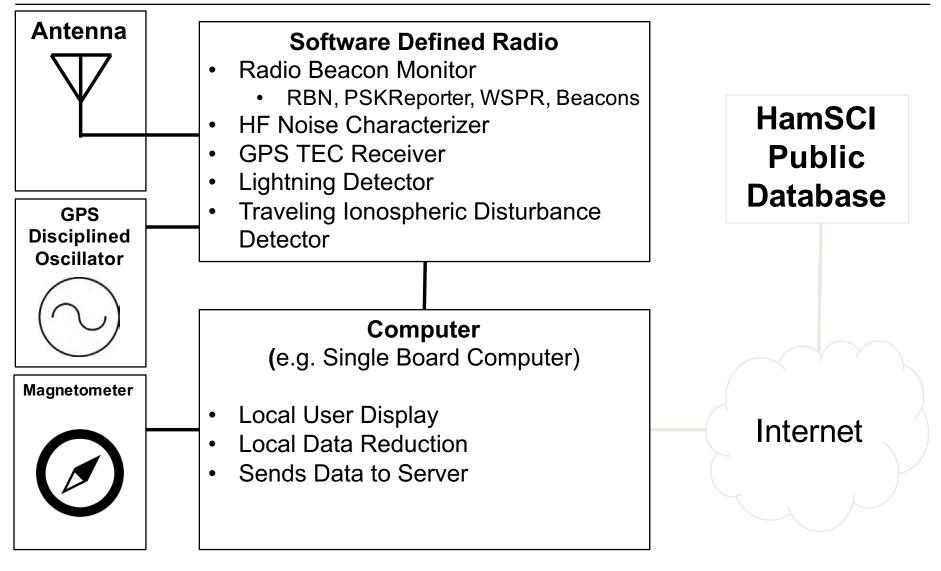


Photo: Jessie Eastland (https://en.wikipedia.org/wiki/File:Desert\_Electric.jpg)



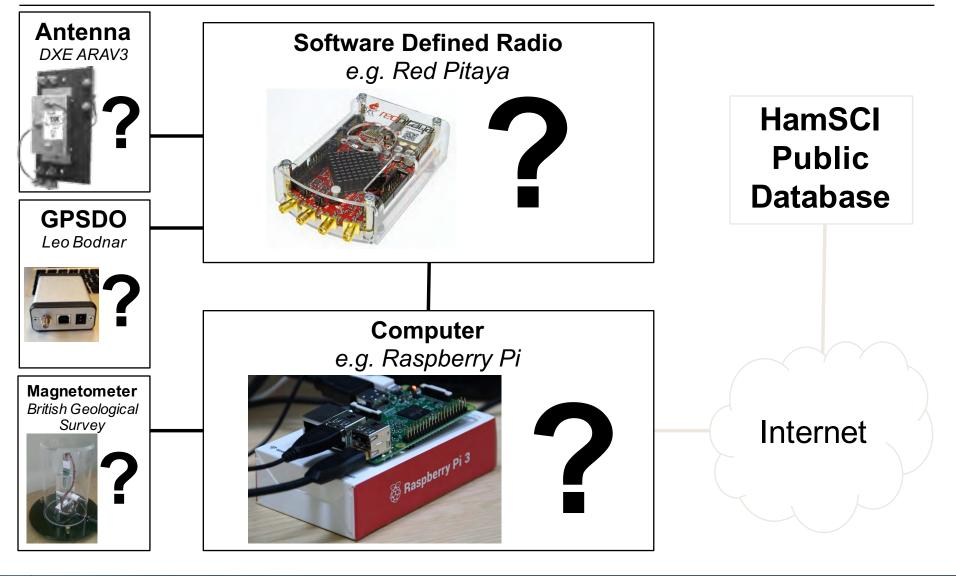


### **Personal Space Weather Station**



<u>Ham</u> <u>S</u> <u>C</u> <u>I</u> http://hamsci.org NJIT

#### Some possible hardware...



<u>Ham</u> <u>S</u> <u>C</u> <u>I</u> http://hamsci.org NJIT

# **Target Specifications**

- •Useful to ham radio, space science, and space weather communities.
- •\$100 to \$500 (??) price range (accessible)
- •Modular Instrument Design
  - Easy ability to add or remove instruments, especially in software architecture
- •Small footprint

http://hamsci

- •Nice User Interface/Local Display
- Standard format to send data back to a central repository

frissell@njit.edu

•Open community-driven design

# Networking/Infrastructure

- App Ecosystem
  - Publish/Subscribe?
- Data & Science Transfer
  - Near real-time continuous monitoring
  - Run Coordinated Campaign
  - Request raw data from clients

(Use ring buffer for past data)

Retain ability to operate without
 Internet





#### **Benefits to Owner**

- •PSWxS should also be useful to the local user/owner.
- Local display
- •Web interface

http://hamsci

- Ideas
  - Identify which bands are active
  - Characterize local RF environment
  - Provide visual display of instrument data (both past and present)
  - Act as a general receiver



# HF Receiver Instrument





#### Where do we start?

- •General purpose HF Receiving Instrument.
- •Why?
  - Few networks of widespread scientific HF radio receivers currently exist.
  - "Signals of opportunity" available.
  - Extremely flexible research tool.
  - Directly applicable to ham radio.
  - Radio is TAPR's Bread and Butter 😳



#### Where do we start?

•General purpose HF Receiving Instrument.

#### **Raw IQ**

0.1 - 60 MHz Well Calibrated and Documented



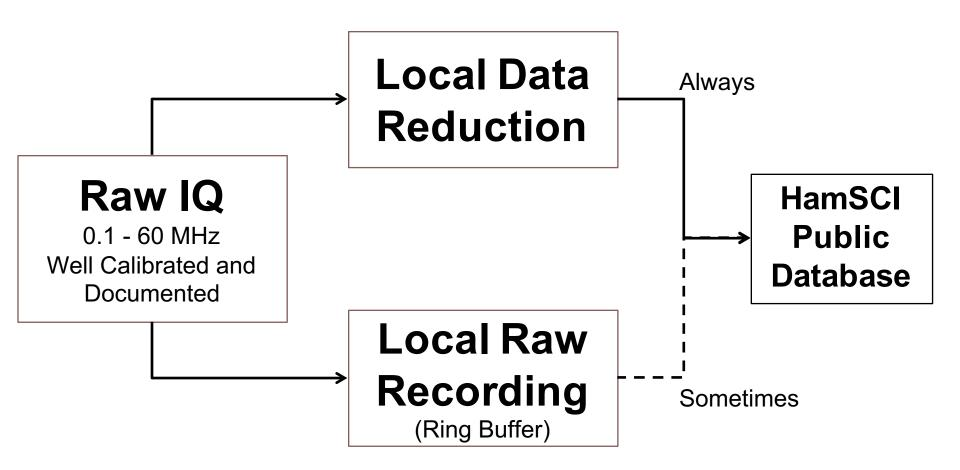


#### Where does this go?

HamSCI

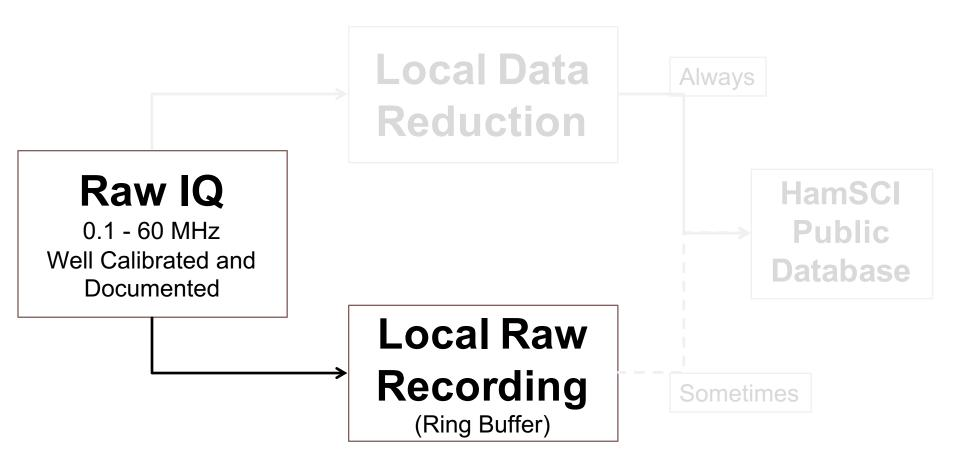
http://hamsci.org

#### •General purpose HF Receiving Instrument.



#### Where does this go?

#### •General purpose HF Receiving Instrument.



<u>Ham</u>SCÏ http://hamsci.org



### **Quality Raw IQ is the Foundation**

•Quality HF raw IQ  $\rightarrow$  all downstream research and operational products.





#### **HF Receiver Specifications**

#### What I Want

Raw Spectrum from DC to Daylight

**Multiple Input Channels** 

Absolute amplitude-calibrated receiver (i.e. Field Strength Meter)

Calibrated system noise

Accurate frequency resolution

Accurate timing and location (enable interferometry)

Known antenna system characteristics

Infinite recording storage capacity







#### **HF Receiver Specifications**

What I Want	<b>Reality/Implementation</b>	
Raw Spectrum from DC to Daylight	8-192 kHz Slice Receivers Across HF	
Multiple Input Channels	2 Input Channels	
Absolute amplitude-calibrated receiver (i.e. Field Strength Meter)		
Calibrated system noise	<ul> <li>Inclusion of local, known noise source</li> </ul>	
Accurate frequency resolution	To accuracy provided by GPSDO	
Accurate timing and location (enable interferometry)	<ul> <li>To accuracy provided by GPSDO</li> </ul>	
Known antenna system characteristics	<ul> <li>Provide recommendations to user</li> <li>Make easy for user to add metadata</li> </ul>	
Infinite recording storage capacity	<ul><li>Ring buffer</li><li>Ability to request periods of raw data</li></ul>	





## Do things like this exist today?

- •Not at a low to moderate cost
- •Ettus has the performance, but not cost effective for this application
  - Lots of choices of daughterboards/frequencies
  - Ethernet interface
  - Inputs for external 10 MHz and PPS
  - Time stamps data





### **Measuring Noise**

- •Jim Frazier KC5RUO talked about issues of understanding noise in FT8/JT65/JT9... it's not easy!
- •Exact numbers are less important (e.g. a wide variety of bandwidths can be used for the noise measurement as long as you know what you used!)
- •Standardization and documentation is very important.
- •Example noise sources
  - Atmospheric Noise

http://hamsci

- Lightning Noise
- Instrumental (self-generated noise)
- Cosmic noise



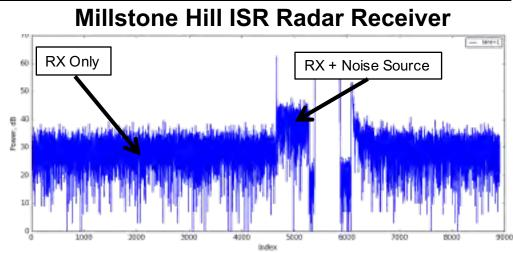
## **Measuring Noise**

•Calibrated Local Noise Source

HamSCI

http://hamsci.org

- • $P = K_B T (BW)$
- •Could a reference noise source be integrated on the receiver board?





#### Importance of Metadata

- •RF Instrument Metadata
  - Center Frequency
  - Bandwidth
  - Impulse Response
  - Sampling Fidelity (e.g. # of bits)
  - Voltage to ADC Calibration Number

frissell@njit.edu

- Timestamp (UTC Locked)
- Station Metadata

http://hamsci.org

- Station ID
- Station Configuration
- Geographic Location

### MIT Haystack DigitalRF Software

- Provides a solution for storing all metadata with IQ data
- •Uses standardized HDF5 data format
- •GnuRadio Source and Sink Blocks
- •Open Source

https://github.com/MITHaystack/digital\_rf







# **Project Goals and Timeline**





#### **Future Developments**

- Software/Network Architecture
  - Very Near Future
  - Network Security
- •Transmitter?
- •Add instruments?
- •Experimental features?





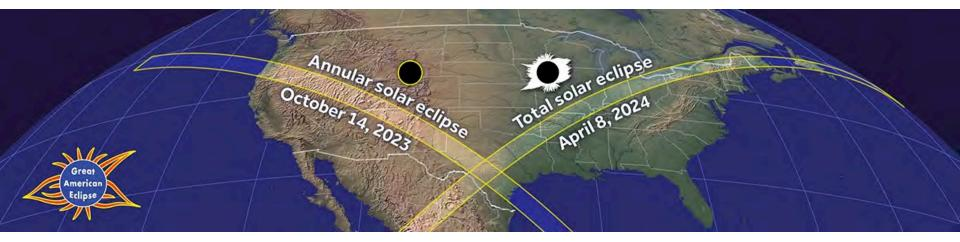
#### Eclipses 2023 and 2024

- Eclipses in 2023 and 2024 are great targets for the Personal Space Weather Station
- Example Science Goal

Ham<u>SCI</u>

http://hamsci.org

 Look for TID wave signatures in both GPS-TEC and the HF receiver?



[https://www.greatamericaneclipse.com/]

#### Timeline

1211

Yr	Date	HF Rx Hardware	Station Software	Server Software
1	HamSCI 2019	Specifications & Initial Design		
	TAPR 2019	Prototype	Interface and Data Specification	Interface and Database Specification
2	HamSCI 2020		Data Structure Implementation	Database Implementation
	TAPR 2020	Beta Version	Prototype Science/Eng Products	Aggregate Data Test Science Products
3	HamSCI 2021		Refine Science/Eng Products	Refine Science Products
	TAPR 2021	Field Tests	Field Tests	Field Tests
4	HamSCI 2022	Review & Refine	Review & Refine	Review & Refine
	TAPR 2022	Manufacture		
5	HamSCI 2023	Distribute and Deploy		
	TAPR 2023	Annular Eclipse		
6	HamSCI 2024	Total Eclipse		
	TAPR 2024			Analyze Data

N





# Thank you!





#### **Works Cited**

de Castro, Gómez, A.I. Astrophys Space Sci (2009) 320: 97. https://doi.org/10.1007/s10509-008-9894-4

Chimonas, G. & Hines, C. O. (1970), Atmospheric gravity waves launched by auroral currents, *Planetary And Space Science*, 18(4), 565--582, http://dx.doi.org/10.1016/0032-0633(70)90132-7.

Francis, S. H. (1974), A Theory of Medium-Scale Traveling Ionospheric Disturbances, J. Geophys. Res., 79(34), 5245--5260, http://dx.doi.org/10.1029/JA079i034p05245.

Frissell, N. A., Baker, J. B. H., Ruohoniemi, J. M., Gerrard, A. J., Miller, E. S., Marini, J. P., West, M. L., & Bristow, W. A. (2014), Climatology of medium-scale traveling ionospheric disturbances observed by the midlatitude Blackstone SuperDARN radar, Journal Of Geophysical Research: Space Physics, <u>http://dx.doi.org/10.1002/2014JA019870</u>.

Frissell, N. A., Miller, E. S., Kaeppler, S. R., Ceglia, F., Pascoe, D., Sinanis, N., Smith, P., Williams, R., & Shovkoplyas, A. (2014), Ionospheric Sounding Using Real-Time Amateur Radio Reporting Networks, Space Weather, http://dx.doi.org/10.1002/2014SW001132.

Frissell, N. A. (2016). Ionospheric Disturbances: Midlatitude Pi2 Magnetospheric ULF Pulsations and Medium Scale Traveling Ionospheric Disturbances (Doctoral dissertation, Virginia Tech), <u>http://hdl.handle.net/10919/74976</u>.

Frissell, N. A., J. B. H. Baker, J. M. Ruohoniemi, R. A. Greenwald, A. J. Gerrard, E. S. Miller, and M. L. West (2016), Sources and characteristics of medium-scale traveling ionospheric disturbances observed by high-frequency radars in the North American sector, *J. Geophys. Res. Space Physics*, 121, 3722–3739, doi:10.1002/2015JA022168.

Greenwald, R. A., Baker, K. A., Dudeney, J. R., Pinnock, M., Jones, T. B., Thomas, E. C., Villain, J.-P., Cerisier, J.-C., Senior, C., Hanuise, C., Hunsucker, R. D., Sofko, G., Koehler, J., Nielsen, E., Pellinen, R., Walker, A. D. M., Sato, N., & Yamagishi, H. (1995), DARN/SuperDARN: A global view of the dynamics of high-latitude convection, Space Sci. Rev., 71:761-796, https://doi.org/10.1007/BF 00751350.

Grocott, A., Hosokawa, K., Ishida, T., Lester, M., Milan, S. E., Freeman, M. P., Sato, N., & Yukimatu, A. S. (2013), Characteristics of medium-scale traveling ionospheric disturbances observed near the Antarctic Peninsula by HF radar, Journal Of Geophysical Research: Space Physics, http://dx.doi.org/10.1002/jgra.50515.

McComas, D. J., R. W. Ebert, H. A. Elliott, B. E. Goldstein, J. T. Gosling, N. A. Schwadron, and R. M. Skoug (2008), Weaker solar wind from the polar coronal holes and the whole Sun, *Geophys. Res. Lett.*, 35, L18103, doi: 10.1029/2008GL034896.

Nishioka, M., Tsugawa, T., Kubota, M., & Ishii, M. (2013), Concentric waves and short-period oscillations observed in the ionosphere after the 2013 Moore EF5 tornado, Geophysical Research Letters, 40(21), 5581--5586, http://dx.doi.org/10.1002/2013GL057963,

Samson, J. C., Greenwald, R. A., Ruohoniemi, J. M., & Baker, K. B. (1989), High-frequency radar observations of atmospheric gravity waves in the high-latitude ionosphere, Geophys. Res. Lett., 16(8), 875--878, <a href="http://dx.doi.org/10.1029/GL016i008p00875">http://dx.doi.org/10.1029/GL016i008p00875</a>.

Samson, J. C., Greenwald, R. A., Ruohoniemi, J. M., Frey, A., & Baker, K. B. (1990), Goose Bay Radar Observations of Earth-Reflected, Atmospheric Gravity Waves in the High-Latitude lonosphere, J. Geophys. Res., 95(A6), 7693--7709, http://dx.doi.org/10.1029/JA095iA06p07693.

Sigernes, F., M. Dyrland, P. Brekke, S. Chernouss, D. A. Lorentzen, K. Oksavik, and C. S. Deehr (2011), Two methods to forecast auroral displays, *J. Space Weather Space Clim.*, 1 (1) A03, DOI: 10.1051/swsc/2011003.

Stern, D. P. (1994), The art of mapping the magnetosphere, J. Geophys. Res., 99(A9), 17169–17198, doi: 10.1029/94JA01239.

Thomas, E. G., J. B. H. Baker, J. M. Ruohoniemi, A. J. Coster, and S.-R. Zhang (2016), The geomagnetic storm time response of GPS total electron content in the North American sector, J. Geophys. Res. Space Physics, 121, 1744–1759, doi: 10.1002/2015JA022182.



