Into the Ionosphere: Real-Time Aurora Mapping Through Citizen Science

Laura Brandt, New Mexico Consortium (NMC) and NASA; Dr. Elizabeth MacDonald, NMC and NASA

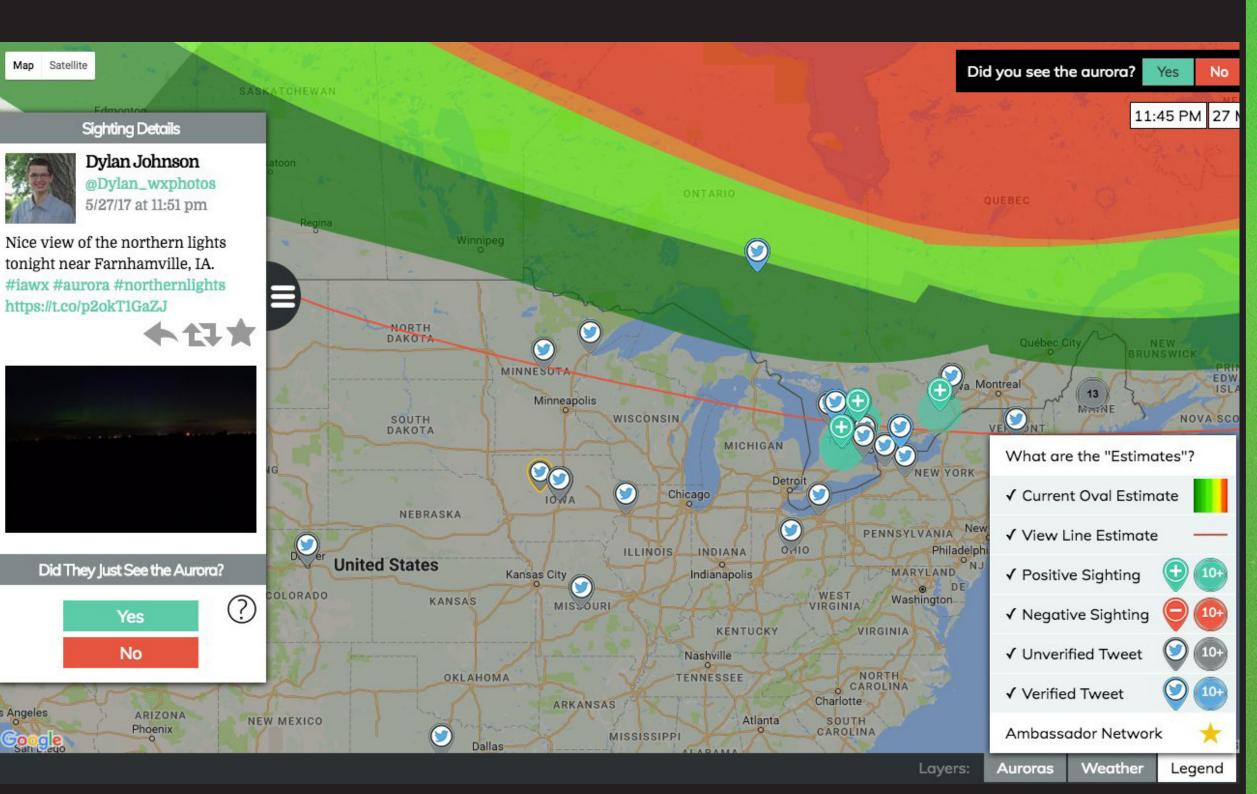


Image capture of the Aurorasaurus website, 2017

Aurorasaurus Is...


- The first and only citizen science project that **maps aurora sightings**, providing real-time validation, alerting registered users, and enhancing scientists' ability to image large solar storms.
- A hybrid, assimilative platform reliant on crowdsourcing and community science reports through our website, free apps, and Twitter.
 Verification of tweets is also crowdsourced.




STEVE by citizen scientist Catalin Tapardel

Data-Driven Discoveries

- Social media can provide accurate, detailed, real-time indications of space weather events (Case et al, 2015.)
- Combining citizen science reports with a traditional solar wind-driven auroral precipitation model enables greater spatial resolution of auroral visibility and the ability to generate localized alerts (Case et al., 2016a).
- Utilizing crowdsourced verification of real-time aurora sightings is successful (Case et al., 2016b).
- A structure recognized by citizen scientists but unidentified by science is associated with subauroral ion drift (SAID) and is now known as Strong Thermal Emission Velocity Enhancement, or STEVE (MacDonald et al., 2018).
- Datasets are made publicly available to encourage further discoveries (Kosar et al., 2018).



Citizen Scientists Map Auroras in Real Time, Make Discoveries, and Improve Alerts



References Cited

- Case, N. A., et al., (2015), Mapping auroral activity with Twitter.
 Geophys. Res. Lett., 42, 3668–3676. doi: 10.1002/2015GL063709.
- Case, N. A., et al., (2016a), A real-time hybrid aurora alert system: Combining citizen science reports with an auroral oval model, Earth and Space Science, 3, 257–265, doi:10.1002/2016EA000167.
- Case, N.A., et al., (2016b). Determining the accuracy of crowdsourced tweet verification for auroral research. Citizen Science: Theory and Practice, 2016. <u>ISSN 2057-4991</u>
- Case, N. A., et al., (2016c), Using citizen science reports to define the equatorial extent of auroral visibility, Space Weather, 14, 198–209, doi:10.1002/2015SW001320.
- Kosar, B. C., et al., (2018). Aurorasaurus Database of Real-Time, Crowd-Sourced Aurora Data for Space Weather Research. Earth and Space Science, 5(12), <u>970-980</u>.
- MacDonald, E. A., et al., (2018). New science in plain sight:
 Citizen scientists lead to the discovery of optical structure in the upper atmosphere. Science Advances. DOI: 10.1126/sciadv. aaq0030
- Wiggins et al., A Science Products Inventory for Citizen-Science Planning and Evaluation, BioScience, Volume 68, Issue 6, June 2018, Pages 436–444, https://doi.org/10.1093/biosci/biy028
- Hunnekuhl, M., & MacDonald, E. (2020). Early ground-based work by auroral pioneer Carl Størmer on the high-altitude detached subauroral arcs now known as "STEVE". Space Weather, 18, e2019SW002384. https://doi.org/10.1029/2019SW002384
- For more information about the topics on this poster, read our retrospective blog post at: http://blog.aurorasaurus.org/?p=724





The authors are grateful to Burcu Kosar for her assistance.

Citizen scientist, photographer, and aurora chaser Hugo Sanchez contributes data to Aurorasaurus.

Photo by Hugo Sanchez

Category	Science Product	Aurorasaurus
Communication	Blogs (Y/N)	57 Aurorasaurus blog posts + 7 NASA features
Communication	Newsletters (Y/N)	11 newsletters, 2016-17, and distributed 10k-12k brochures
Communication	Presentations (Y/N)	35+
Communication	Videos (Y/N)	Aurorasaurus YouTube: 16 videos, 5 playlists
Communication	Website (Y/N)	Aurorasaurus website
Data	APIs (Y/N)	Our own API and we use the Twitter search API
Data	Data packages (#)	76 downloadable files on Zenodo
Data	Metadata (Y/N)	Description is in Kosar et al. 2018
Data	Requests (# requests, transfer volume)	5,929 unique downloads on Zenodo, totaling 111.7 GB
Data	Specimens/samples (#)	More than 7,000 reports; plus tweets, photos and observation numbers in AWS database
Data	Visualizations (Y/N)	Aurorasaurus map, graphs as figures in publications
Management	Decision support (Y/N)	No, but citizen science stakeholders use the map and data to make their own decisions.
Management	Forecasting/models (Y/N)	Increasing accuracy of OVATION Prime aurora forecasting model
Management	Regulatory action (Y/N)	No
Written	Dissertations, theses (#)	One thesis: Formalizing Citizen Science: Creating a New Paradigm in Space Weather Policy, by Michael Cook
Written	Grants awarded (#, \$)	7 grants
Written	Reports (#)	2 white papers: Astronomy Decadal, NSF annual grant report 2017
Written	Scholarly publications (#)	21+ publications
Category	Data Practice	Aurorasaurus
Findable	Data available from project website (Y/N)	No. Data is visible in real-time but not downloadable
Findable	Data available from repositories or registries (Y/N)	Yes
Accessible	Downloadable data file(s) available (Y/N)	Yes, from Zenodo
Accessible	Tools for data exploration (Y/N)	Map display of data. Queryable to past dates. Not offline software exploration
Accessible	Data licensing specified (Y/N)	
	Data licensing specified (1714)	Yes: Creative Commons Attribution Non Commercial 4.0 International
Accessible	Metadata available (Y/N)	Yes: Creative Commons Attribution Non Commercial 4.0 International Some metadata displayed on map
Accessible Accessible	3. , ,	
	Metadata available (Y/N)	Some metadata displayed on map Not sure
Accessible	Metadata available (Y/N) API documentation (Y/N) Data recorded in standard formats fo	Some metadata displayed on map Not sure
Accessible Interoperable	Metadata available (Y/N) API documentation (Y/N) Data recorded in standard formats fo discipline (Y/N)	Some metadata displayed on map Not sure No, standard format not yet established Accurate real-time aurora prediction does not exist. Aurorasaurus collects real-ti
Accessible Interoperable Reusable	Metadata available (Y/N) API documentation (Y/N) Data recorded in standard formats fo discipline (Y/N) Uniqueness of data (describe)	Some metadata displayed on map Not sure No, standard format not yet established Accurate real-time aurora prediction does not exist. Aurorasaurus collects real-tiground-based aurora data 5 years
Accessible Interoperable Reusable Reusable	Metadata available (Y/N) API documentation (Y/N) Data recorded in standard formats fo discipline (Y/N) Uniqueness of data (describe) Time scale of data (# yrs)	Some metadata displayed on map Not sure No, standard format not yet established Accurate real-time aurora prediction does not exist. Aurorasaurus collects real-tiground-based aurora data 5 years Inhabited areas of Earth that experience auroras—geographic boundary change depending on space weather and other conditions
Accessible Interoperable Reusable Reusable Reusable	Metadata available (Y/N) API documentation (Y/N) Data recorded in standard formats fo discipline (Y/N) Uniqueness of data (describe) Time scale of data (# yrs) Spatial scale of data (describe) How much data (# data points,	Some metadata displayed on map Not sure No, standard format not yet established Accurate real-time aurora prediction does not exist. Aurorasaurus collects real-tiground-based aurora data 5 years Inhabited areas of Earth that experience auroras—geographic boundary change
Accessible Interoperable Reusable Reusable Reusable Reusable	Metadata available (Y/N) API documentation (Y/N) Data recorded in standard formats fo discipline (Y/N) Uniqueness of data (describe) Time scale of data (# yrs) Spatial scale of data (describe) How much data (# data points, describe) Errors documented (Y/N) Quality assurance or quality control	Some metadata displayed on map Not sure No, standard format not yet established Accurate real-time aurora prediction does not exist. Aurorasaurus collects real-tiground-based aurora data 5 years Inhabited areas of Earth that experience auroras—geographic boundary change depending on space weather and other conditions 9,519 raw observations in 2015-16, but the program has been in place since 20 Tweet validation process in place
Accessible Interoperable Reusable Reusable Reusable Reusable Reusable Reusable	Metadata available (Y/N) API documentation (Y/N) Data recorded in standard formats for discipline (Y/N) Uniqueness of data (describe) Time scale of data (# yrs) Spatial scale of data (describe) How much data (# data points, describe) Errors documented (Y/N) Quality assurance or quality control documented (Y/N)	Some metadata displayed on map Not sure No, standard format not yet established Accurate real-time aurora prediction does not exist. Aurorasaurus collects real-tiground-based aurora data 5 years Inhabited areas of Earth that experience auroras—geographic boundary change depending on space weather and other conditions 9,519 raw observations in 2015-16, but the program has been in place since 2017. Tweet validation process in place Yes, in report (Kosar et al, 2018)
Accessible Interoperable Reusable Reusable Reusable Reusable Reusable Reusable Reusable	Metadata available (Y/N) API documentation (Y/N) Data recorded in standard formats for discipline (Y/N) Uniqueness of data (describe) Time scale of data (# yrs) Spatial scale of data (describe) How much data (# data points, describe) Errors documented (Y/N) Quality assurance or quality control documented (Y/N) Changes documented (Y/N)	Some metadata displayed on map Not sure No, standard format not yet established Accurate real-time aurora prediction does not exist. Aurorasaurus collects real-tiground-based aurora data 5 years Inhabited areas of Earth that experience auroras—geographic boundary change depending on space weather and other conditions 9,519 raw observations in 2015-16, but the program has been in place since 20 Tweet validation process in place Yes, in report (Kosar et al, 2018) Github on software; version control
Accessible Interoperable Reusable Reusable Reusable Reusable Reusable Reusable	Metadata available (Y/N) API documentation (Y/N) Data recorded in standard formats for discipline (Y/N) Uniqueness of data (describe) Time scale of data (# yrs) Spatial scale of data (describe) How much data (# data points, describe) Errors documented (Y/N) Quality assurance or quality control documented (Y/N)	Some metadata displayed on map Not sure No, standard format not yet established Accurate real-time aurora prediction does not exist. Aurorasaurus collects real-tiground-based aurora data 5 years Inhabited areas of Earth that experience auroras—geographic boundary change depending on space weather and other conditions 9,519 raw observations in 2015-16, but the program has been in place since 2017. Tweet validation process in place Yes, in report (Kosar et al, 2018)

Top: Science Products. Bottom: Data Practices. Credit: Aurorasaurus

Evaluation and Innovation

- Aurorasaurus is collaborating with field leaders to synthesize interdisciplinary evaluation frameworks for citizen science.
- We applied the quantitative "A Science Products
 Inventory for Citizen-Science Planning and Evaluation"
 (Wiggins et al, 2018) to Aurorasaurus (see chart above)
 and integrated qualitative metrics
- We posit that citizen science project evaluation should benefit citizen scientists as stakeholders



Hearts in the Ice are overwintering in Svalbard doing "extreme citizen science," including for Aurorasaurus. Credit: Hearts in the Ice

Join us!

- Aurorasaurus builds partnerships with local enthusiast groups that benefit the aurora science and citizen science communities. Join our Ambassador group to help build a broader community of practice.
- Visit aurorasaurus.org or download our app from iTunes or the Play Store (coming soon!) to make reports
- Follow our e-newsletter, Twitter @TweetAurora, and Facebook, or contribute a blog post
- Questions? Email aurorasaurus.info@gmail.com